

GEO-DARMA Update and Status

WG Disasters 16

21 September, 2021 – Teleconference

Ivan Petiteville, Chair, GEO-DARMA SC Andrew Eddy, Secretary, GEO-DARMA SC





GEO-DARMA – Recent Progress 1/3



Latest GEO Programme Board review team made following assessment:

- Review Team congratulated GEO-DARMA on strong relationships with regional institutions.
- Projects have been slow to start due to funding problems and now COVID.
- Prospects for better results in 2021 in Africa (PRIDE) and Asia (UNGGIM).
- Recommends selecting priorities and pushing for faster implementation for projects.



GEO-DARMA – Recent Progress 2/3



GEO-DARMA has focused on developing interest for new projects, especially in Africa and LAC:

- PRIDE-Botswana: RCMRD and Uni Bochum aimed to partner for a proposal to develop a PRIDE pilot in Botswana; proposal did not go forward due to insufficient funding possibilities for RCMRD; new proposal opportunities being sought.
- Colombian University risk reduction effort: project to showcase local risk reduction projects using high resolution imagery (suspended due to COVID but could start again in future)



GEO-DARMA – Recent Progress 3/3



- NASA working with Honduras for long-term risk reduction and expects proposal on Honduras work in March 2022
- Long-term collaboration with CEPREDENAC: build on RO Demo activation work to provide satellite data for long-term recovery monitoring and risk reduction efforts (CEPREDENAC GIS Team) – capacity building effort to reach across Honduras, Guatemala, Costa Rica and Dominican Republic, with possible extension to all CEPREDENAC countries (9)



Other collaboration and next steps



- ESCAP: still waiting on requirements from UN-GGIM project on integrated geospatial monitoring for land accounting and SDGs
- PRIDE-Botswana: proposal was not submitted end March because RCMRD withdrew due to lack of funding (ESA bid capped non-European participation at 15%); new mechanisms being investigated by Uni Bochum for later bid
- CEPREDENAC GIS Team has defined longer term DRR needs for GEO-DARMA request Q3 2021 – interest in Pleiades data, possibly CSK and SAOCOM (under evaluation) – see AOIs in following slides – Formal GEODARMA proposal to be submitted late September 2021



GUATEMALA West

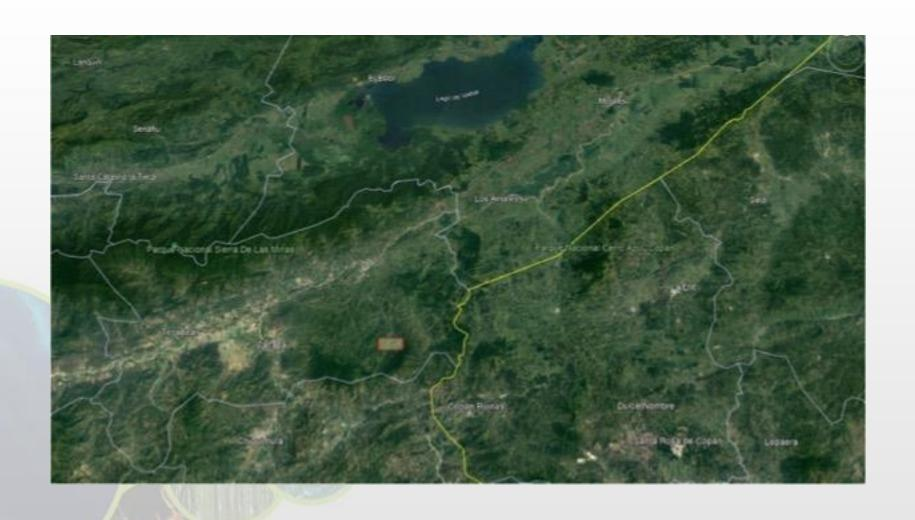






GUATEMALA East

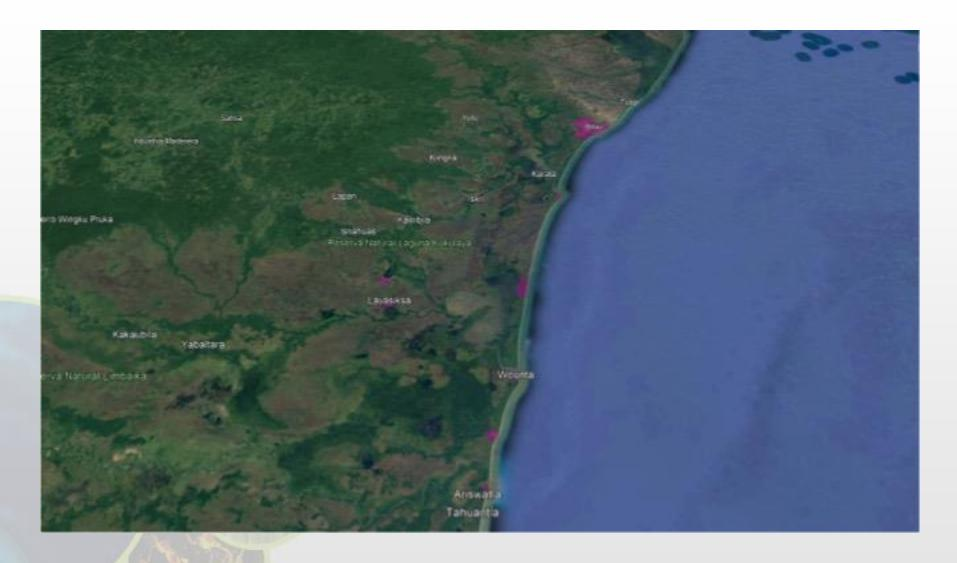






NICARAGUA Caribbean North (5 areas)

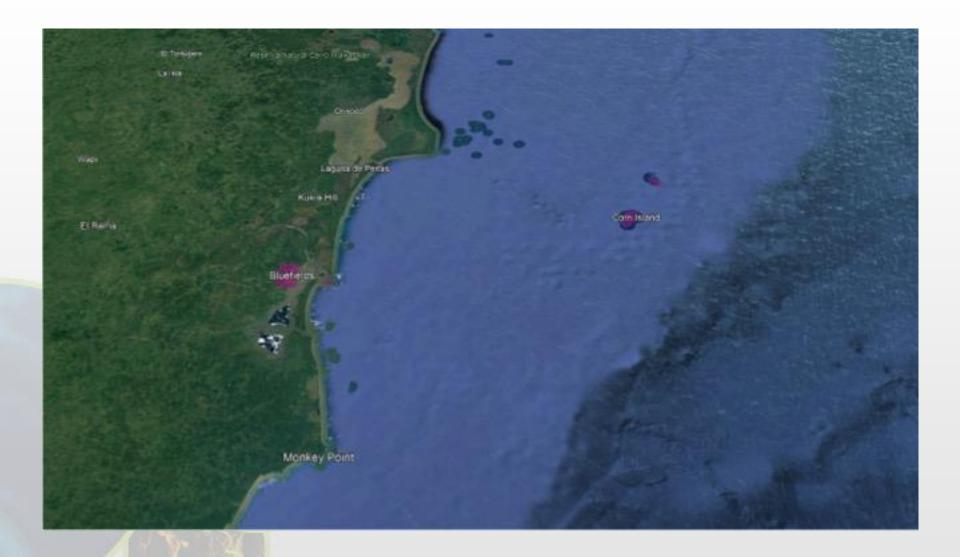






NICARAGUA South Caribbean (3 areas)







Honduras 50 km2







Honduras 25 km2









Thank you!

<u>ivan.petiteville@esa.int</u> <u>andrew.eddy@athenaglobal.com</u>