

# CEOS/WGCV/LPV Update

Committee on Earth Observation Satellites
(CEOS)
Working Group on Calibration and Validation
(WGCV)
Land Product Validation (LPV) Subgroup

Miguel Román (NASA GSFC) – LPV Chair

41st Plenary of the Working Group on Calibration & Validation Hosted by: The Japan Aerospace Exploration Agency (JAXA)

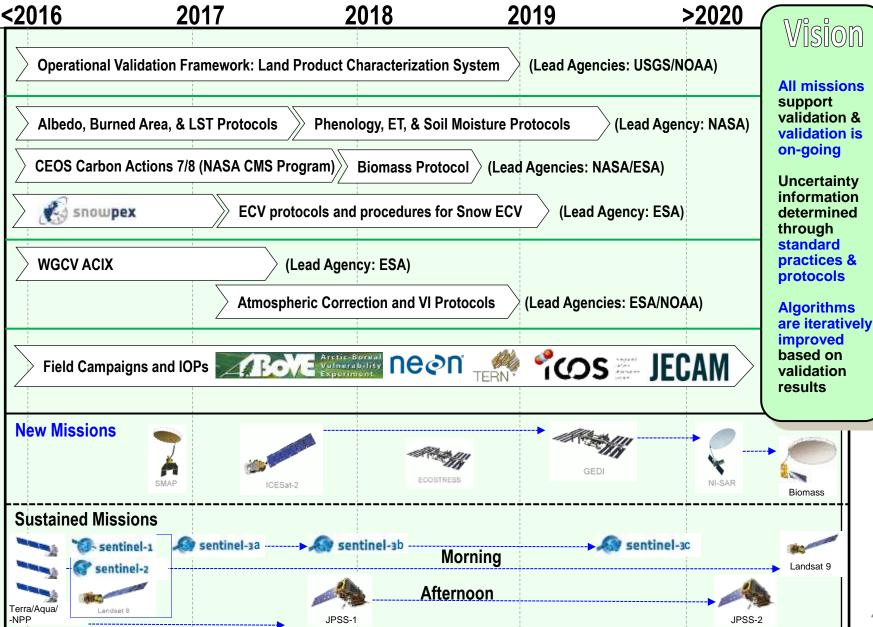
# LPV Status Report: WGCV-41

- LPV Chair Transition and Roadmap
- LPV Working Group meeting and participation in ESA's Living Planet Symposium
- Search for LPV focus area co-leads
- TOPC Land Surface Temperature a recent addition to GCOS list of ECVs
- Vegetation Index & Land Surface Phenology Workshop (November 9-10, 2016)
- LPV special session at AGU'16 (12-16 December, 2016)
- Upcoming Field Campaigns of Opportunity

# LPV Chair Transition and Roadmap

- Miguel Román began his Chairmanship in March, 2016 and will lead the group forward for the next 3 years.
- Key Deliverables:
  - Return of a Vegetation Index focus area to LPV, with close ties to Land Surface Phenology.
  - Formation of Above Ground Biomass focus area and associated validation activities.
  - Development of validation protocols, with a focus on Albedo and Land Surface Temperature.
  - Engage CEOS Land Agencies in the development of LPV's
     Validation Framework.
  - Participation in airborne & field campaigns of opportunity (MALIBU).

# **CEOS-LPV 5-Year Roadmap**



# CESS

# LPV Working Group Meeting

LPV meeting convened during the ESA Living Planet symposium (Prague)

Represented by NASA, USGS, NOAA, ESA, EUMETSAT, and JRC scientists (28 total participants).



#### **Topics Discussed:**


- 1.CEOS WGCV Chair Report (Albrecht von Bargen);
- 2. Review the CEOS-LPV Stages, Definitions, and Metrics for Validation;
- 3. Finalize response to the CEOS Carbon Strategy and related actions;
- 4. Discuss ongoing and future calibration/validation activities with international observation networks (e.g., NEON, TERN, and ICOS);
- 5.Review the latest Implementation Plan from the Global Climate Observing System (GCOS-IP) and the updated requirements for Terrestrial Essential Climate Variables (ECVs).

# OH S

#### Search for LPV focus area co-leads

Snow Cover*, Sea Ice	Thomas Nagler (ENVEO, Austria)	Tao Che (Chinese Academy of Sciences)
Surface Radiation (Reflectance, BRDF, Albedo*)	Crystal Schaaf (U Mass Boston)	Alessio Lattanzio (EUMETSAT)
Land Cover* and Land Use Change	Pontus Olofsson (Boston University)	Martin Herold (Wageningen University, NL)
Above Ground Biomass*	Vacant	Vacant
FAPAR*	Arturo Sanchez (University of Alberta)	Nadine Gobron (JRC, IT)
Leaf Area Index*	Oliver Sonnentag (University of Montreal)	Stephen Plummer (ESA)
Fire* (Active Fire, Burned Area)	Luigi Boschetti (University of Idaho)	Kevin Tansey (University of Leicester, UK)
Land Surface Temperature* (LST and Emissivity)	Simon Hook (NASA JPL)	Jose Sobrino (University of Valencia, SP)
Soil Moisture*	Tom Jackson (USDA ARS)	Wolfgang Wagner (Vienna Univ of Technology, AT)
Land Surface Phenology	Matt Jones (Oregon State University)	Jadu Dash (U Southhampton)
Vegetation Index	Tomoaki Miura (University of Hawaii)	Marco Vargas (NOAA/NESDIS/STAR)

# **CEOS-LPV Subgroup Composition (23)**



Gov't : 10

Academia: 13

Male: 20

Female: 03

3-year appointments (9 new openings in Dec 2016).

LPV Chair & Vice-Chair Goals: To ensure geographic, thematic, and gender diversity.



# Land Surface Temperature (LST) ECV

LST & Emissivity focus area made a strong case during TOPC-18 Panel for inclusion as an Essential Climate Variable (ECV). Key players: ILST&E, NASA and the ESA CLORTEMP project















Terrestrial observation panel for climate (TOPC)-18 met in April in Boulder, CO to prepare input for the new GCOS implementation plan. At this meeting, LPV chair Miguel Roman brought the draft before the panel for inclusion. The motion was carried and LST is now included in the official list of GCOS ECVs.

#### 19 Essential Climate Variables



Current focus of TOPC is to identify measurable terrestrial key variables that control the physical, biological and chemical processes affecting climate and are indicators of climate change.

#### Biological/Ecological (6)

Land cover and Land Use Change

**FAPAR** 

Leaf area index

Above ground biomass

Soil carbon

Fire disturbance

#### Hydrological (5)

River discharge

Water use

**Ground water** 

<u>Lakes</u>

Soil moisture

#### Cryospheric (4)

Snow cover

Glaciers and ice caps

Ice sheets and ice shelves

**Permafrost** 

#### **Surface Properties (4)**

<u>Albedo</u>

Land surface temperature

Energy fluxes

Anthropogenic greenhouse gases

New, Revised, and Proposed


#### LPV Vegetation Index & Land Surface Phenology Workshop

Host: USGS Fort Collins Science Center, Fort Collins Colorado, USA.
November 9-10, 2016

#### Workshop Goals:

- 1. Initiate the development of validation protocols for Vegetation Index and Land Surface Phenology products.
- 2. Develop a strategy to move one or more operational Land Surface Phenology Products and one or more Vegetation Index Products to validation Stage II.

The targeted participant list (20) aims to have at least one representative or PI from each of the VI or LSP Products, as well as the PhenoCam and Observation Networks, to ensure comprehensive input and representation across products in the development of validation protocols.





LPV special session at:



(26 Abstracts Received: Ranked 5th in AGU Biogeosciences)

Session Description:

The Land Product Validation (LPV) sub-group of the CEOS Working Group on Calibration and Validation (WGCV) aims to address the challenges associated with the validation of global land products.

This session will offer scientists the opportunity to showcase recent validation efforts covering the following measurements: (1) Snow Cover, (2) Surface Albedo, (3) Land Cover, (4) Leaf Area Index, (5) Fraction of Absorbed Photosynthetically Active Radiation, (6) Active Fires, (7) Soil Moisture;

- (8) Above-Ground Biomass; (8) Land Surface Temperature;
- (9) Phenology, and (10) Vegetation Indexes.

A primary focus will be on global accuracy assessment, intercomparison activities, and the establishment of consensus guidelines for in-situ measurements and derived products.



# E S

## CEOS Above Ground Biomass: Terrestrial Scanning LiDAR Scoping Activity



Practicality Optimizations:

- 3.4 kg
- 33 second scan
- IP68 waterproof
- · Wireless operation


Fusing GLiHT airborne
LiDAR (yellow) with the
underlying UMB Canopy
Biomass Lidar (CBL)
(red) provides additional
information on the
undercanopy structure.

UMB CBL (RIT SICK)	Instrument	RIEGL VZ400
Time-of-flight	Ranging Technique	Time-of-flight
1st and 2nd discrete return	Recorded Data	Multiple discrete return Waveform
0-135 zenith 0-380 azimuth	Scan Configuration	30-130 zenith 0-380 azimuth
905 nm	Wavelengths	1550 nm
0.25 deg 0.50 deg	Angular Resolution	0.04-5.03 mrad zenith 0.04-8.73 mrad azimuth
15 mrad	Beam Divergence	0.35 mrad
1	Laser Class	1
50 Hz	Pulse Rate	100 kHz 300 kHz
3.4 kg	Weight	9.6 kg
40 m	Max. Range	200 m 120 m



Capability Optimizations:

- · 0.04 mrad max resolution
- 200 m max range
- Multiple return / waveform




Validation protocols focusing on: (1) core site selection, (2) field sampling (< 4 ha), (3) scaling techniques, and (4) uncertainty quantification of reference measurements.

# CEOS/WGCV/LPV Airborne Campaigns of Opportunity

# MALIBU Update: (Multi Angle Imaging Bidirectional

Reflectance Distribution Function small Unmanned aerial system)



What is MALIBU: The first semiautonomous sUAS platform at NASA/GSFC with a full blanket exemption to conduct operations across the USA (FAA-Section 333) and Canada (TCAN).

Driver / Need: Multi-angular reference datasets for the assessment of Earth System Data Records (ESDRs), including: satellite-derived spectral/broadband BRF, BRDF, albedo, VI, PRI, LAI/fAPAR, snow cover, and phenology metrics.

#### **Benefits:**

- Next Generation Surface Reflectance Validation Approach (BRF, BRDF, and Aerosol Retrieval).
- Calibration and quality-assurance builds on CEOS-RADCALNET and LPV validation protocols.

## **NASA small-UAS Partnerships:**

GSFC, ARC and BlackSwift Technologies LLC


#### Two Instrument Systems


Soil Moisture (w/ L-Band Radiometer - SBIR)











Multiangle, Multispectral imaging sensors (Román, et al - IRAD) Surface Reflectance/Albedo, VI, LAI&FPAR, and Burned Area.

#### Two Types of s-UAS

**Tempest** (Established Platform)





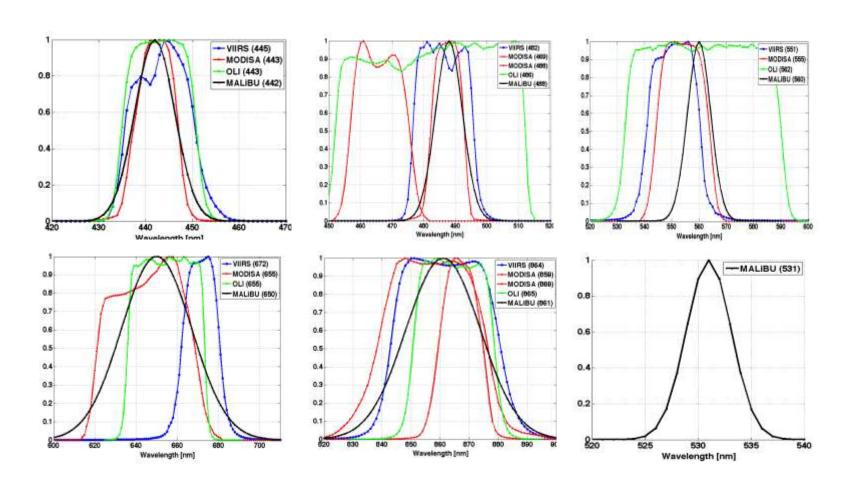
**SuperSwift** (New, GeoScience Tailored Platform)



Electric s-UAS (both):
Max Wt. ~15 lbs
P/L Wt. ~5 lbs
Endurance~1 Hr



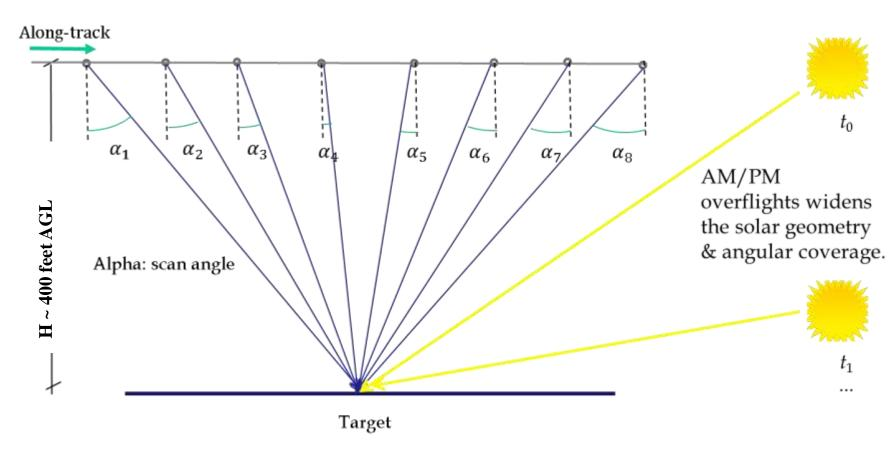
## MALIBU Spectral Response



Two Tetracam optical units matching the optical Land channels of key Land sensors such as Landsat-8 OLI, Sentinel-2 MSI, Sentinel 3-OLCI, 🛅 Terra/Aqua MODIS, Terra MISR, and Suomi-NPP/JPSS VIIRS.



# MALIBU Flight Path



Overlapping scenes along-track provide multi-angular retrievals.

# MALIBU Field Campaign at Pawnee National Grasslands

#### **Play Video:**


https://youtu.be/Vd8c-4rXQOo

[Back Up File: MALIBU\_Test\_Flights\_Pawnee\_National\_Grasslands\_001-003.mp4]



### **MALIBU First Light Results**

(Red: 0-0.3; Green 0-0.3; Blue 0-0.3)



0.24

0.21

0.18

0.15

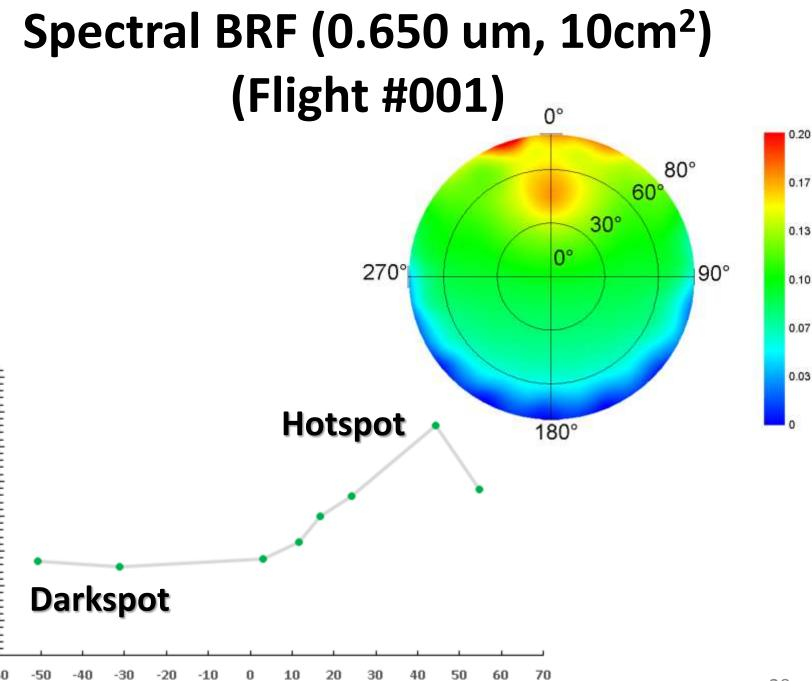
0.12

0.09

0.06

0.03

0



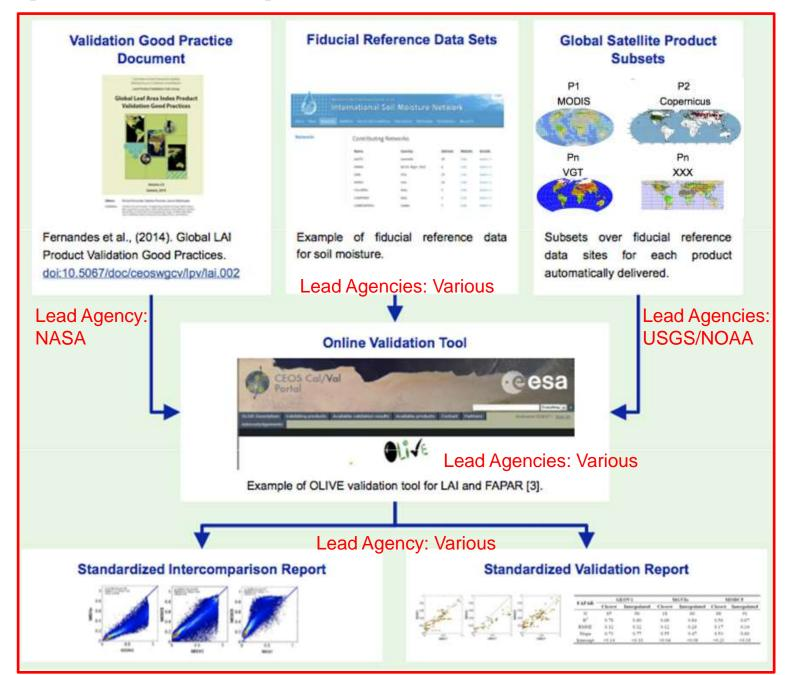
View Zenith Angle

#### **WGCV-41: LPV Subgroup Recommendations**

- LPV-R.2016-1: Formalize a coordination strategy between CEOS agencies (e.g., NASA, NOAA, ESA, USGS, CSIRO) and terrestrial observation programs (BSRN, NEON, TERN, ICOS) to promote collaboration and sharing of resources during intensive cal/val exercises.
- LPV-R.2016-2: Encourage the use and application of Terrestrial LiDAR Scanning (TLS) sensors for validation of Carbon Products.
- LPV-R.2016-3: Formalize agency roles and commitments vis-à-vis the CEOS Cal/Val Portal and associated terrestrial reference networks (BSRN and International Soil Moisture Network).

# CESS

#### [Re: LPV-R.2016-3] CEOS/WGCV/LPV Validation Framework



# CEOS/WGCV/LPV



Visit our web site, subscribe to the listserv! <a href="https://linear.gov">lpvs.gsfc.nasa.gov</a>