

Agency Report - Geoscience Australia

Adam Lewis, Medhavy Thankappan

APPLYING GEOSCIENCE TO AUSTRALIA'S MOST IMPORTANT CHALLENGES





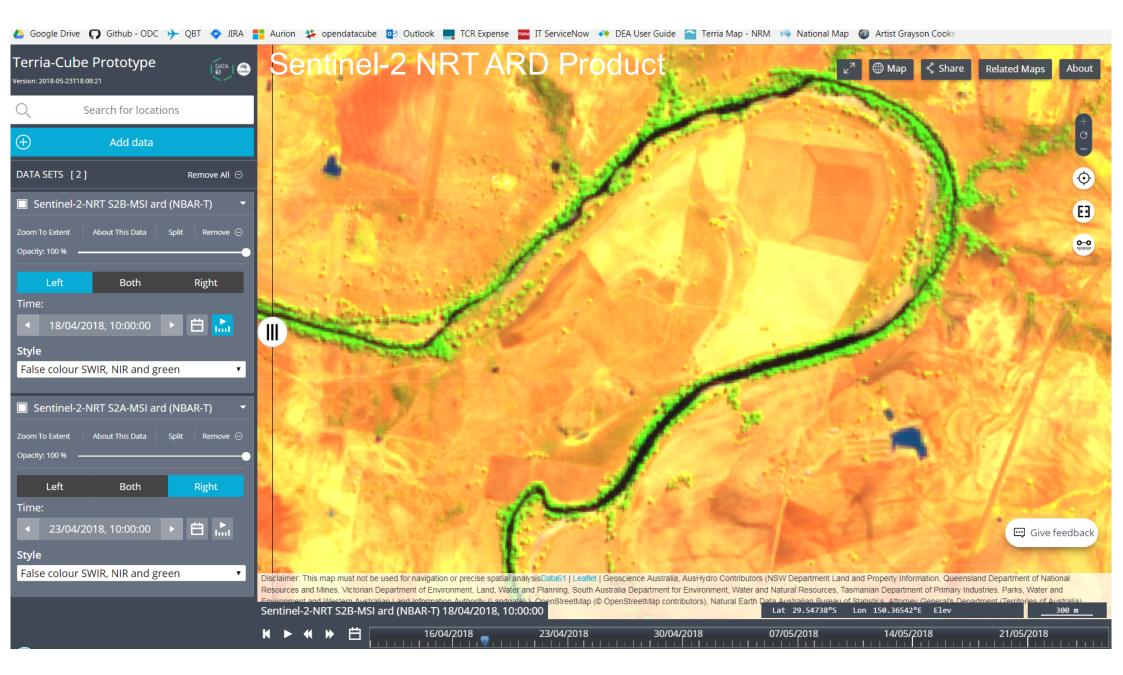
GEUSCIENCE AUSTRALIA

Structured time-series



A fundamental requirement is: EO data that have been processed to a minimum set of requirements and organised into a form that allows immediate analysis with a minimum of additional user effort, and, interoperability both through time and with other datasets ...**Analysis Ready Data**

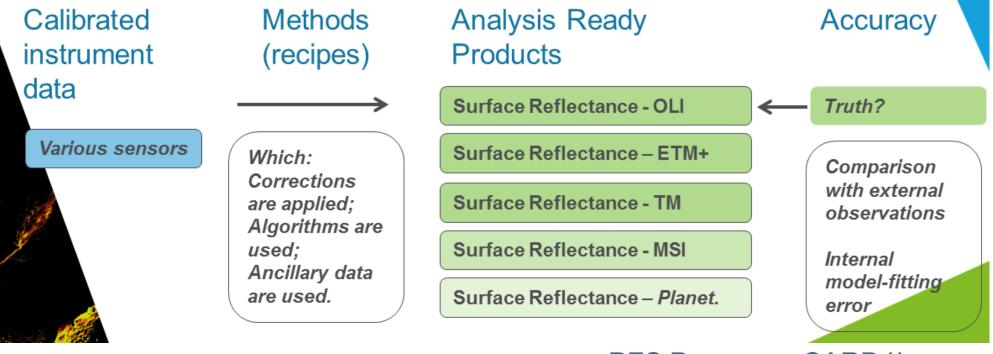
🝐 Google Drive 🎧 Github - ODC 🦖 QBT 💠 JIRA	📙 Aurion 🗱 opendatacube 📴 Outlook 💻 TCR Expense 🔤 IT ServiceNow 🚸 DEA User Guide 🅋 Terria Map - NRM 📫 National Map 🚳 Artist Grayson Cooke
Terria-Cube Prototype	Sentinel-2 NRTARD Product
Q Search for locations	
(+) Add data	
DATA SETS [2] Remove All \ominus	
Sentinel-2-NRT S2B-MSI ard (NBAR-T)	
Zoom To Extent About This Data Split Remove O Opacity: 100 %	
Left Both Right	
Time:	
▲ 18/04/2018, 10:00:00 ►	
Style	
False colour SWIR, NIR and green	
Sentinel-2-NRT S2A-MSI ard (NBAR-T)	
Zoom To Extent About This Data Split Remove 🔿	
Opacity: 100 % 🛛 — — — — — — — — — — — — — — — — — —	
Left Both Right	
Time:	
 ₹ 23/04/2018, 10:00:00 ► ☐ ► 	Give feedback
Style	
False colour SWIR, NIR and green 🔹	Disclaimer: This map must not be used for navigation or precise spatial analysisData61 Leaflet Geoscience Australia, AusHydro Contributors (NSW Department Land and Property Information, Queensland Department of National Resources and Mines, Victorian Department of Environment, Land, Water and Planning, South Australia Department for Environment, Water and Planning, South Australia Department for Environment, Land, Water and Planning, South Australia Department for Environment, Land, Water and Natural Resources, Tasmanian Department of Primary Industries, Parks, Water and
	Sentinel-2-NRT S2B-MSI ard (NBAR-T) 18/04/2018, 10:00:00 Sentinel-2-NRT S2B-MSI ard (NBAR-T) 18/04/2018, 10:
	K ► K I 16/04/2018 23/04/2018 30/04/2018 07/05/2018 14/05/2018 21/05/2018



ARD products need validation

- Field measurements are important for the on-going development of rigorous ARD products that are validated
- Validation is needed to:
 - Verify results and make comparisons
 - Direct effort towards key areas for improvement
 - Characterise product uncertainty
 - Model the effects on down-stream products
 - Develop better products
- The DEA program has an ARD team with calibration and validation capability, and supports participation in the ARD agenda driven by CEOS (LSI-VC, WGCV, WGISS)

Example ARD products for validation



PFS Process - CARD4L

Focus of validation is not *how* the corrections are made, but *how* effective the corrections are

Continental scale validation of surface reflectance

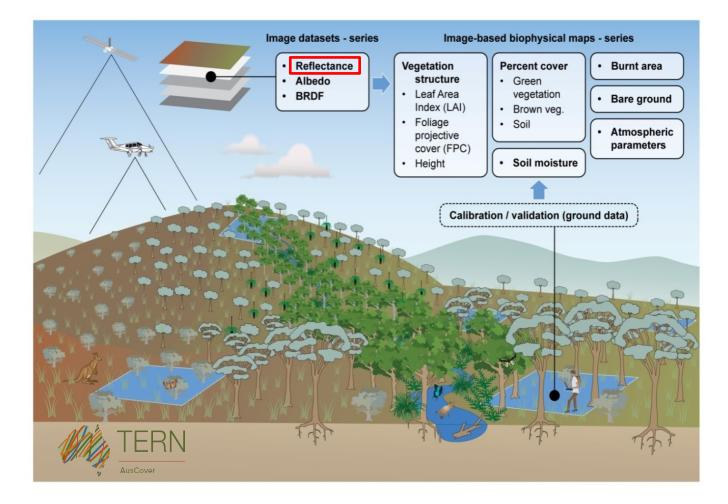
Field data collection coordinated by CSIRO under a Project Agreement, funded through Digital Earth Australia (DEA)

Two phases of field data acquisition, near-coincident with satellite overpass (L8, S2a, S2b)

Good practice protocols for coordinated multi-temporal data acquisition by multiple teams

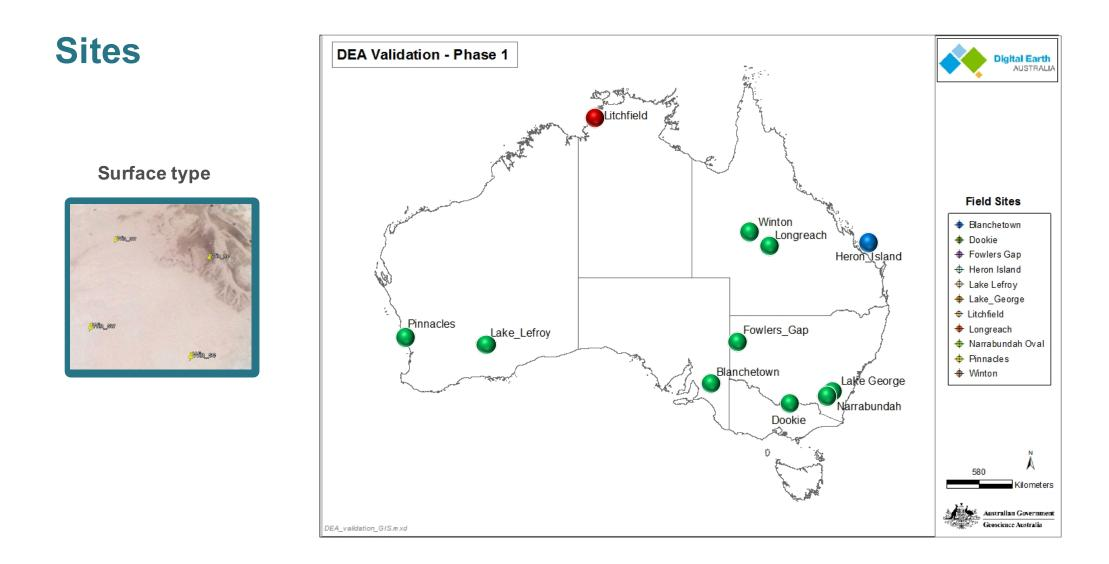
Data collection commenced in March 2018 and continues to Dec 2018

Field data to be managed as a national collection



SR Validation - Collaborators






GEOSCIENCE AUSTRALIA

© Commonwealth of Australia (Geoscience Australia) 2018

Drone based validation (Litchfield, NT)





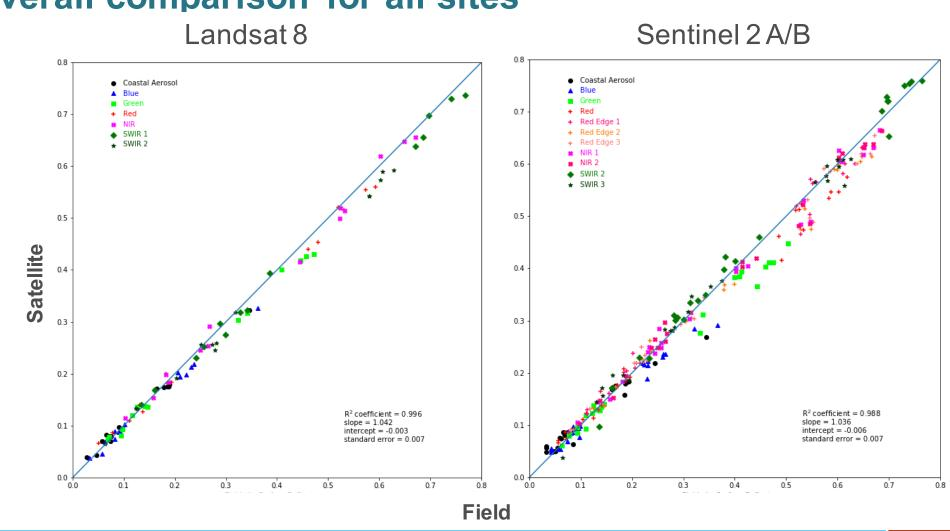
Miniature Spectrometer



Drone based spectral data collection trial over Litchfield site synchronous with a Sentinel-2a overpass as a preparatory exercise for Phase 2

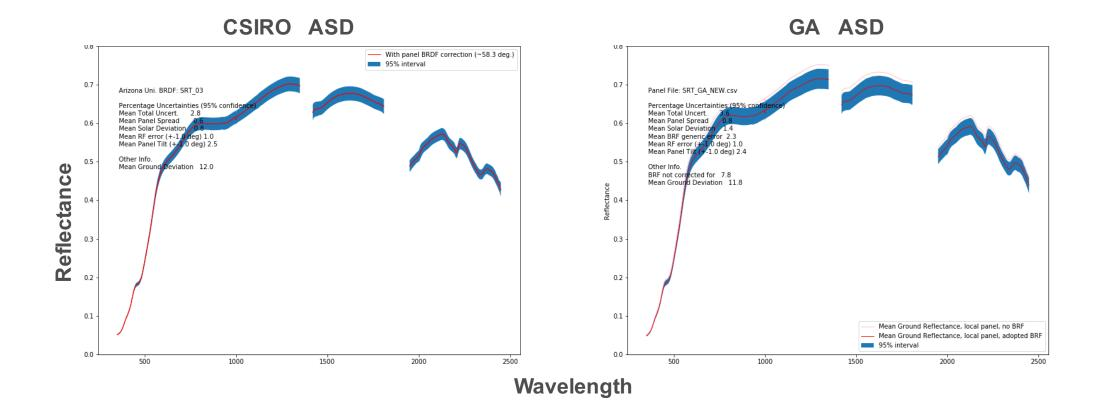
Field Spectroscopy Facility **DEA Validation Workshop** eccoe Digital Earth AUSTRALIA **Curtin University** Brisbane 16-17 August 2018 THE UNIVERSITY OF QUEENSLAND MELBOURNE UNIVERSITY OF WOLLONGONG AUSTRALIA maj tec 4.4.4 1 TERN

Left to right : Dale Hughes (ANU), Arko Lucieer (Uni Tas), Ian Lau (CSIRO), Lola Suarez (Uni Melb), Stuart Phinn (Uni Qld), Guy Byrne (GA), Ken Clarke (Uni Adl), Kurt Thome (NASA), Stefan Maier (Maitec), Tim Malthus (CSIRO), Andrew Walsh (GA), Cindy Ong (CSIRO), Lan-Wei Wang (GA), Fuqin Li (GA), Laurie Chisholm (Uni Wol), Peter Fearns (CSIRO), and Medhavy Thankappan (GA)



Overall comparison for all sites

Quantifying uncertainty : field measurements



Surface reflectance validation on WGCV work plan


Importance of surface reflectance validation as precursor

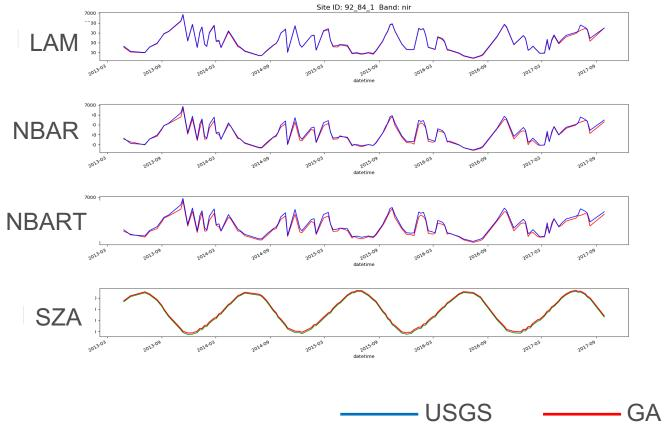
Continental SR validation protocols in Australia for global adoption

Involvement of WGCV subgroups such as LPV and IVOS



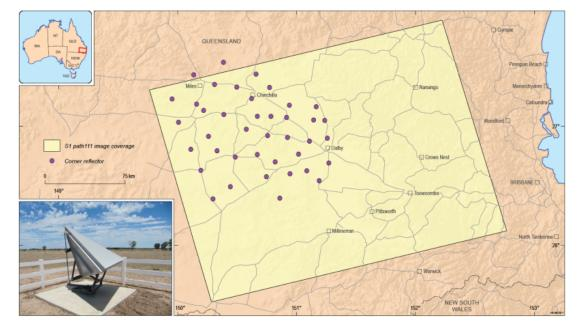
ARD intercomparison tool





SAR calibration validation and ARD

40 permanently deployed corner reflectors in Queensland (Surat Basin) supporting routine Sentinel-1 radiometric and geometric cal / val and other SAR missions (FRM4SAR)

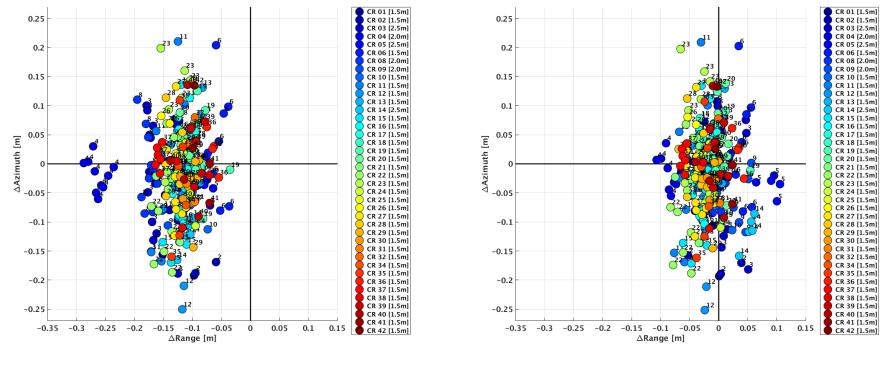


Corner Reflectors in the Surat Basin QLD









No mount model adjustment

With mount model adjustment

TanDEM-X ScanSAR products from 2017 04 18 to 2017 09 08 - 7 passes in total

Re-survey of Queensland CR array

- Original survey measured this point
- CR apex is required for geometric cal/val
- All 40 sites re-surveyed in May/June 2018
- New CR apex positions by early 2019.
- Average range offsets:

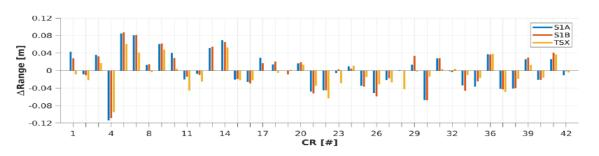


Figure 23: Average range offset for the individual CRs computed from range residuals of the experimentally calibrated Sentinel-1 IW data (see Table 8) and the TerraSAR-X ScanSar data (range results of Figure 13).

Results courtesy C. Gisinger, DLR

GEOSCIENCE AUSTRALIA © Commonwealth of Australia (Geoscience Australia) 2018 22° CRA ΔH 0.242

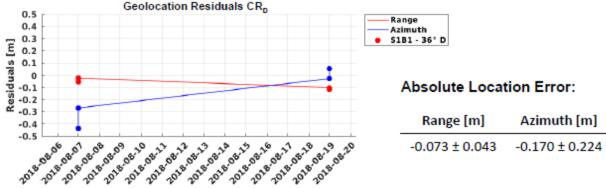


New calibration CRs at Yarragadee Geodetic observatory

Yarragadee is one of the few fundamental geodetic stations that co-locates all four geodetic techniques (GNSS, VLBI, SLR, DORIS)

In August 2018 the station was equipped with two 1.5m trihedral CRs permanently mounted with one CR facing east and the other CR facing west to support both ascending and descending passesSuccessful

Sentinel-1B range and azimuth geolocation analysis using the coordinates obtained with TerraSAR-X

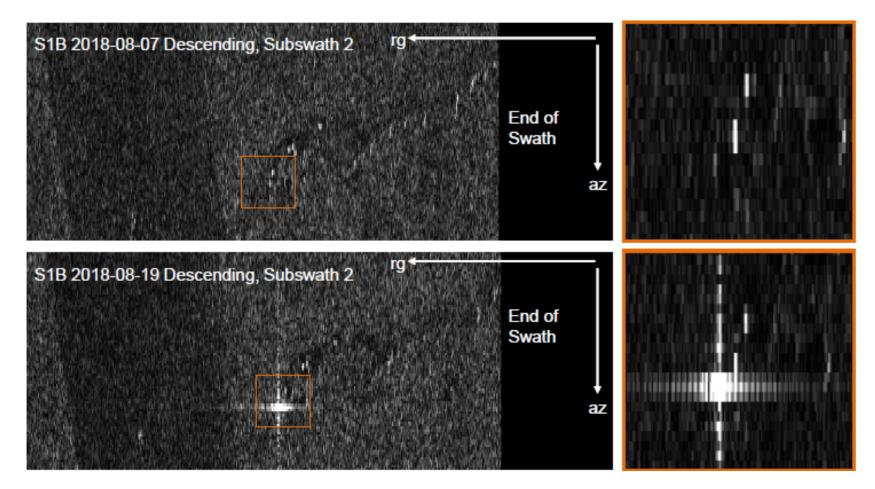




Results from initial analysis by Christoph Gisinger , DLR

Calibration CRs at Yarragadee - Sentinel-1B

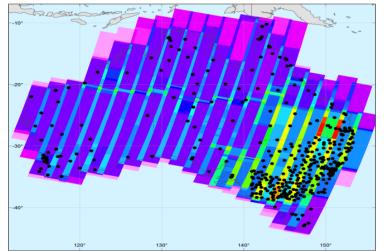





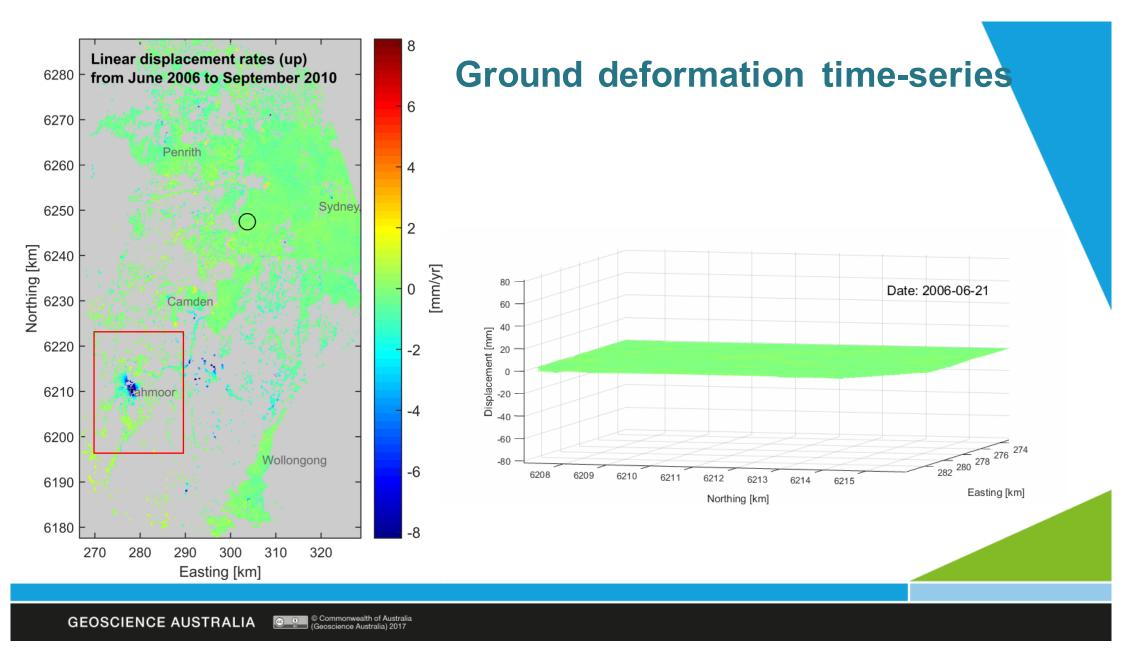
Operational ARD processing for InSAR applications

- Scaling up processing of Sentinel-1 SAR ARD data in Australia through a DEA InSAR Project
- As part of the project GA is contributing to definitions for InSAR ARD products, working with LSI-VC:
 - Interferogram
 - Coherence

Workflow to be implemented for the Australian State of Victoria and validated for scaling up to a national product





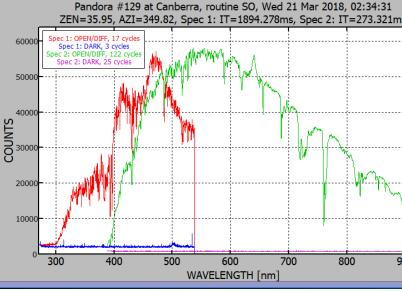


Hosting ESA Pandora instruments

BlickO v1.4.2

		t -35.34°, Lon 149.16°, 600m a.s.l.
Spectrometer 1 connected	Reset spectrometer 1	Readings at 02:34:56
Spectrometer 2 connected	Reset spectrometer 2	Spec1-Board Temp 22.50°C
Head sensor connected	Reset filterwheels	Spec2-Board Temp 22.19°C
Cemperature controller connected	Get temperature readings	Spec-Control Temp 14.97°C
Tracker connected	Reset tracker	Spec-Auxil Temp 17.35°C

Wed 21 Mar 2018, 02:34:32 Finished routine FQ of schedule 'align.sked'. Wed 21 Mar 2018, 02:34:32 Executing routine SO of schedule 'align.sked' ..



Pandora spectrometers fill gap in satellite validation network







GA has successfully installed and deployed two Pandora spectrometers on behalf of the European Space Agency. The instruments fill a key gap in southern hemisphere data for the Pandonia network, a ground-based instrument network for monitoring air pollution and satellite validation. Data are now being generated by the two spectrometers, and can be accessed through the network servers. Read the full story on our website.

Successful execution of this project was achieved across GA through close collaboration between the National Earth and Marine Observation Branch in the Environmental Geoscience Division, and the Observatories and Science Support Branch in the Community Safety and Earth Monitorina Division.

GA operating two Pandoras supportin (in the Community Safety and Earth Monitoring Division.

Upcoming meetings

Attending the LSI-VC6 meeting JRC Ispra Italy 5-7 Sep 2018 Attending the JACIE + ECCOE workshops 17-20 Sep 2018 Support for hosting IVOS 31 at Perth Australia – 26 March 2019 Living Planet Symposium May 2019, Milan

ARD session at Living Planet Symposium 2019



2019 Living Planet Symposium 13-17 May 2019, MiCo - Milano Congressi

Milan, Italy

We are pleased to invite you to participate in the European Space Agency's 2019 Living Planet Symposium. The event, which is held every three years, will take place on 13–17 May 2019 in Milan, Italy. The Symposium is organised with the support of the Italian Space Agency.

This symposium focuses on how Earth Observation contributes to science and society, and how disruptive technologies and actors are changing the traditional Earth Observation landscape, which is also creating new opportunities for public and private sector interactions.

We look forward to meeting you in Milan.

LPS 2019: Session on Analysis Ready Data

The ARD session will consolidate the current state of knowledge, uptake and benefits of global efforts towards producing Analysis Ready Data (ARD) for Earth observations across the optical, thermal and microwave domains.

Potential topics for this session would include: maturity of ARD products and frameworks; ARD methods, and the availability of ARD products from government and commercial sources; comparison of multi-sensor ARD products; validation of ARD products; and user-uptake of ARD.

You are invited to submit abstracts on these ARD related topics through the LPS 2019 website by **11 November 2018**:

https://lps19.esa.int/QuickEventWebsitePortal/living-planet-symposium-2019/website



Australian Government Geoscience Australia



APPLYING GEOSCIENCE TO AUSTRALIA'S MOST IMPORTANT CHALLENGES

© Commonwealth of Australia (Geoscience Australia) 2018